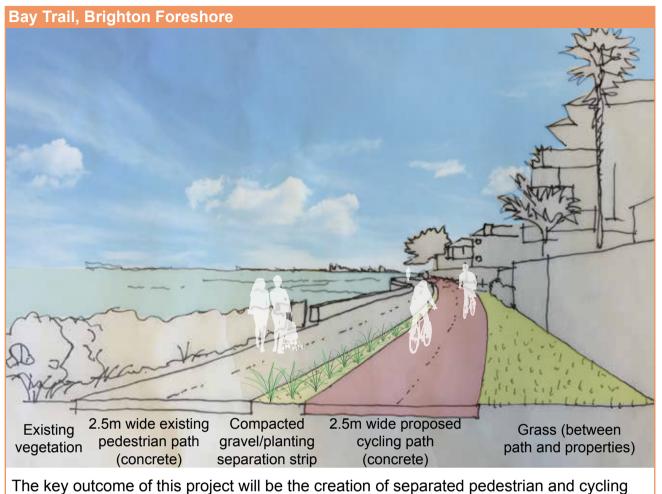
NEW BAY TRAIL PATH FOR CYCLISTS Brighton Foreshore



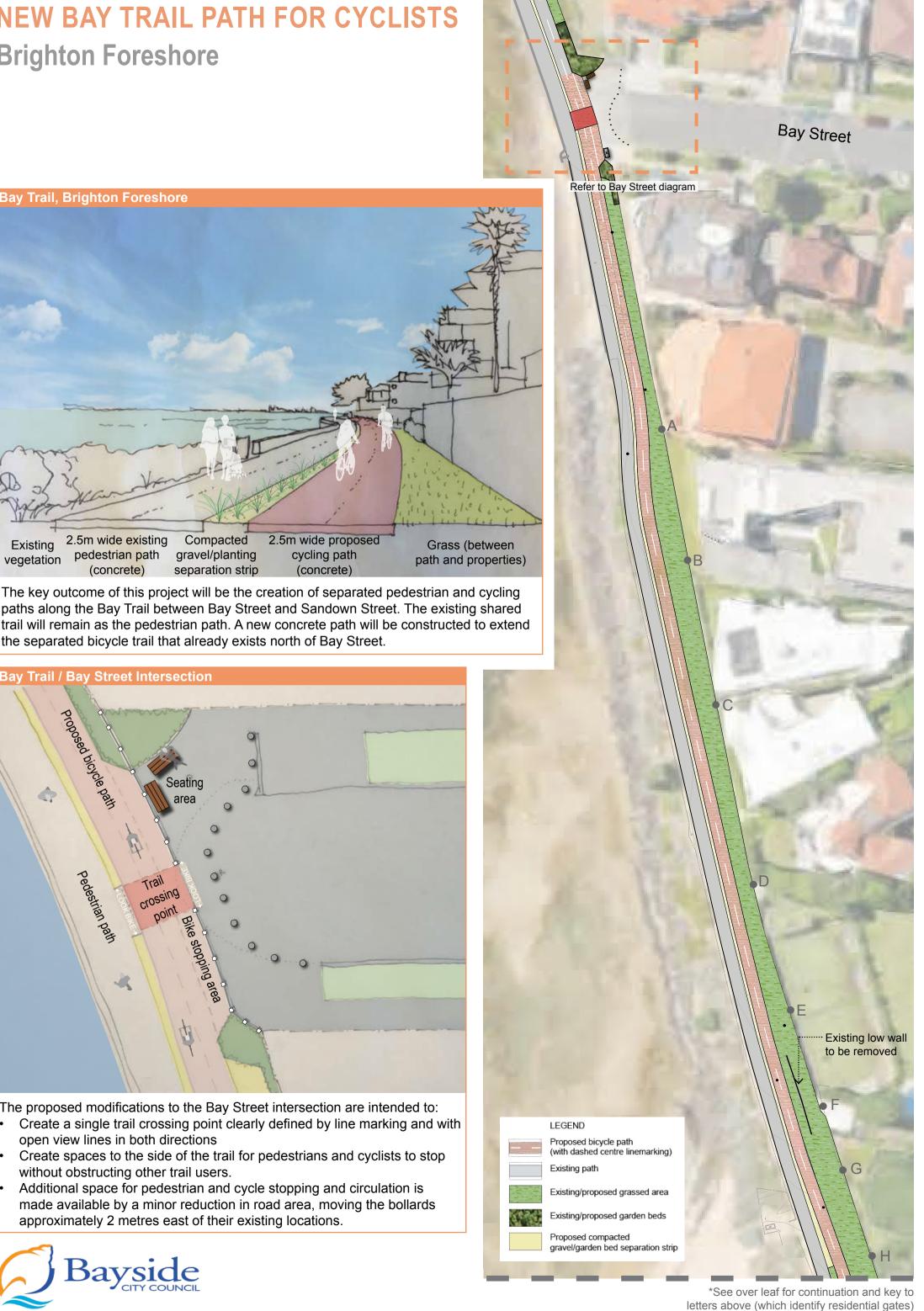
Bay Trail / Bay Street Intersection Seating Pedestrian path crossing

the separated bicycle trail that already exists north of Bay Street.

The proposed modifications to the Bay Street intersection are intended to:

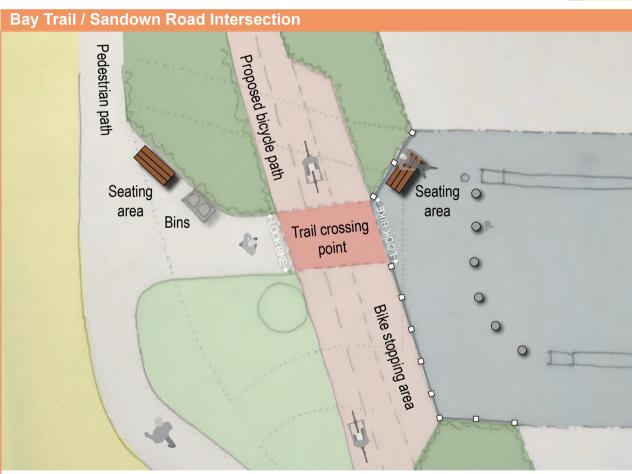
- Create a single trail crossing point clearly defined by line marking and with open view lines in both directions
- Create spaces to the side of the trail for pedestrians and cyclists to stop without obstructing other trail users.
- Additional space for pedestrian and cycle stopping and circulation is made available by a minor reduction in road area, moving the bollards approximately 2 metres east of their existing locations.







The modifications to the end of the Seacombe Grove pedestrian access walkway will provide a paved access path connecting the walkway to the Bay Trail and the dog beach. This will improve access for everyone, particularly people with mobility issues.



The proposed modifications to the Sandown Street intersection are intended to:

- Create a single trail crossing point clearly defined by line marking and with open view lines in both directions
- Create spaces to the side of the trail for pedestrians and cyclists to stop without obstructing other trail users
- Create a transition between the separated and shared pedestrian/cycle trail (the trail will remain shared to the south of Sandown Street)

Distance between residential rear gates and proposed cycling path		
Gate	Address	Distance from gate/garage doors to edge of path
Α	5 St Ninians Road	2.8 metres
В	3 St Ninians Road	4.5 metres
С	2 St Ninians Court	3.9 metres
D	3 St Ninians Court	3.1 metres
E	12 Moule Avenue	4.4 metres
F	14 Moule Avenue	5.7 metres
G	16 Moule Avenue	5.2 metres
Н	16 Moule Avenue	5.3 metres
I	41 Seacombe Grove	5.0 metres
J	39 Seacombe Grove	4.3 metres
K	37 Seacombe Grove	4.8 metres
L	29 Seacombe Grove	Min. 5.8 metres
М	23 Seacombe Grove	5.4 metres
N	19 Seacombe Grove	5.4 metres
0	10 Sandown Street	3.0 metres
Р	10 Sandown Street	3.3 metres
Q	10 Sandown Street	3.8 metres

